DAILY BRIEFING STAGE 08 AL DUWADIMI > RIYADH



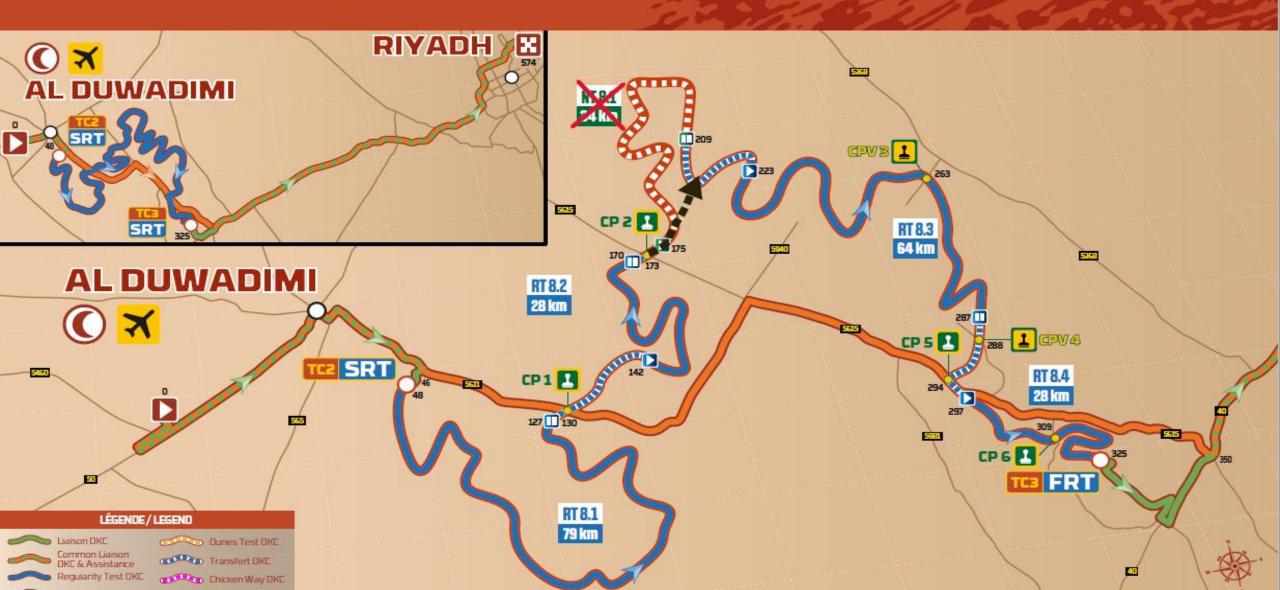


DREAM. DARE. LIVE IT.



STAGE 8 08/01/2023 AL DUWADIMI > RIYADH

LIAISON A 48 km 55 8 277 km LIAISON B 249 km TOTAL 574 km















INFO STAGE



Liaison A: 49 km - SS: 276 km - Liaison B: 249 km

1st Vehicle at TC1 (Bivouac): 06:30

1st Vehicle at TC2 07:25

• 1st Vehicle at SRT 8.1: 07:30

RT 8.1: 78 km

• RT 8.2: 29 km

NT 8.1: canceled

RT 8.3: 64 km

(modified)

RT 8.4: 27 km

CP1: Km 130,46

CP2: Km 172,87

CPV3: Km 262,69

CPV4: Km 288,35

• CP5: Km 294,18

CP6: Km 308,72

DESCRIPTION

GENERAL INFORMATION:

- Short liasion 49 km
- After this short liaison, you have to be awake => first regularity stage = 77 km with a very twisty start of the stage
- RT 8.2 is a proper stage. Careful at KM 160,09 => trial (no timing point to pass the 'trial')
- NT 8.1 canceled
- Third regularity stage of the day = 66 km caution: final 20 km are stony tracks with some danger 1 and danger 2 notes; don't hurry at these notes => no pci after danger 1 or danger 2 notes
- Final RT of the day = a short stage: you start in a stony track but after 5 km you will discover nice roads, a bit sandy, with a lot of junctions. Even if this stage is a short one, it can have a big impact on the classification

























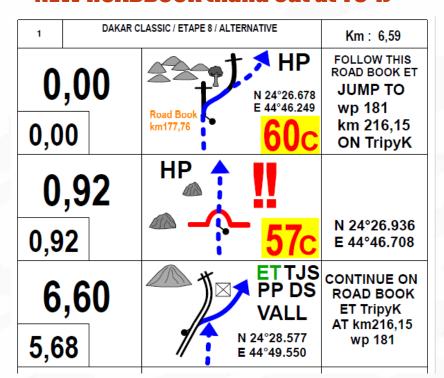




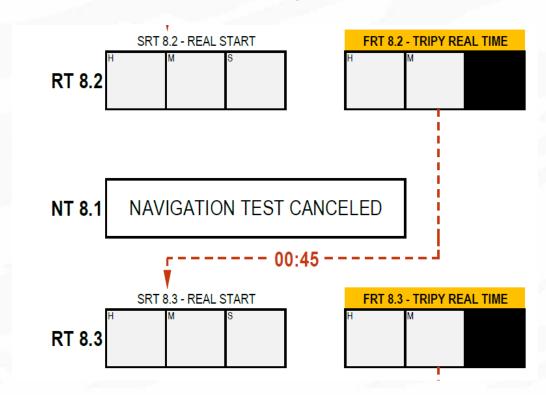


MODIFICATION 1 NAVIGATION TEST CANCELED

NEW ROADBOOK (hand out at TC 1)



TIME CARD

































MODIFICATION 2 NEW FRT 8.3

NEW ROADBOOK (hand out at TC 1)

1	1 DAKAR CLAS		/ ALTERNATIVE FRT 8.3	Km: 4,13
0,0	0	Road km27	RPP DS WADI	FOLLOW THIS ROAD BOOK AND JUMP TO WP 246 KM 284,11
0,00			83 _A	N 24°15.697 E 45°01.182
1,3	32	trace TripyK	Q ^T WADI ET	Q ^T trace TripyK
1,32			SPP	N 24°15.644 E 45°01.944
1,53		Ŋ	SPP	
0,21		1	LONG LIGNE ELECTRIC	N 24°15.552 E 45°02.013
4,1	3	-	N 24°14.172 E 45°02.239	CONTINUE ON ROAD BOOK ET TripyK AT km284.11
2,60			Q ^T PP	wp 246
AT THE PLANNED FRT 8.3 (km286,97) YOUR TRIPY-K DEVICE WILL SHOW YOU A PASSAGE TIME. USE THIS PASSAGE TIME TO CALCULATE YOUR START TIME AT SRT 8.4. A L'ANCIEN FRT 8.3 (km286,97) VOTRE TRIPY-K VOUS DONNERA VOTRE HEURE DE PASSAGE. UTILISER CETTE HEURE POUR				

TARGET TIME CALCULATION

- NEW FRT at KM 278,56
 Follow deviation
- AT OLD FRT (KM 286,97), YOUR TRIPY-K DEVICE WILL SHOW YOU A PASSAGE TIME
- > please use this time to calculate your start time at SRT 8.4































DESCRIPTION

DETAILS:

- From PK 49 59: twisty start of the first regularity stage
- From PK 59 61: a track with a lot of stones; be careful to avoid punctures
- From PK 61 129: smooth roads
- PK 130,46: CP 1 + Speed zone
- From PK 131 160: smooth roads, some 'wadi'
- PK 160,09: CAUTION TRIAL => don't hurry, no timing points during 1 km after this note
- From PK 160 172: smooth roads
- PK 172,87: CP 2 + Speed zone
- From PK 173 193: navigation test canceled (new target time between FRT 8.2 and SRT 8.3 => see time card)
- From PK 193 262: smooth roads
- PK 262,69: CPV 3 be careful; road crossing STOP
- PK 270 285: a lot of 'danger 2' notes
- PK 288,35: CPV 4 be careful; road crossing STOP
- PK 294,18: CP 5
- PK 308,72: CP 6
- PK 309 324: attention to navigation during this part of RT 8.4































DETAILS:

• **FUEL**: Refueling at Bivouac.

Petrol-stations: On liaison A: KM 27,61 KM 30,67 (LAST PETROL STATION BEFORE TC2)

On liaison B: KM 336,56 – 473,59 – 487,58 – 508,39 – 552,45

COMPLICATED ROADBOOK NOTES: Danger !! : KM 100,35 - 100,46 - 197,97 - 227,45 - 237,64 - 271,32 -

271,72 - 272,76 - 274,40 - 274,52 - 284,11 - 284,62 - 285,00 - 292,96

-296,98 - 299,81 - 300,44 - 300,73 - 305,72 - 325,23

SPEED LIMIT ZONE: KM 129,92 (CP 1) – 172,45 (CP 2) – 253,31 – 262,68 (CPV 3) – 288,09 (CPV 4) –

293,86 (CP 5) – 308,35 (CP 6)

COMMON LIAISON WITH ASSISTANCE: 0 km

BRIEFING STAGE 9: MONDAY 9th JANUARY 18h00

















DRIVE SAFE!





DREAM. DARE. LIVE IT.